


Wider Curriculum - Unit Plan for Home learning							
Subject: Geo	graphy Unit: Comparing London Locations Year: 2						
Session							
Session 1	 What is our school like? Look at an aerial photograph of your school. See Resource 1 and find your school. Discuss with someone at home the features you can find. Can you find any of these? Car park, field, playground, road. Take a look at the aerial photograph of another school by using Resource 1 (BWA look at the Alton and vice versa; Belleville sites look at Churchfields and vice versa) and discuss the features of this school. Write down the similarities and differences between your school and the other school you had a look at. You could use the table (Resource 2) to do this. 						
Session 2	What is our local high street like?						
30331011 2	 Look at these photographs of your local high street. See Resource 3 and find the high street closest to your school. Write down a list of what you see. For example, bus stops, cafes, hairdressers etc. Sort your list under the correct headings: shops, food, services (an activity that fulfils a human want or need), houses, and transport. See Resource 4 to support you with this. Look at the photographs of the local high street of another school using Resourc 3 (Belleville Wix Academy look at the Alton and vice versa; Belleville Primary School sites look at Churchfields and vice versa) and discuss what you see on their high street. Discuss whether they are similar or different and why. 	,					
Session 3	What is our local area like?						
	 Watch this <u>video</u> about human and physical features and complete the activity below it. Look at these images which show an aerial view of your local area. See <u>Resource 5</u> and find your local area OR go on <u>Google Maps</u>, find your local area and explore this some more. Write down the human features and physical features that you can identify on your local area map. 						
Session 4	How can we show our local area on a map?						
	 Watch this <u>video</u> to learn more about maps, including how and why we use them. Watch and complete this lesson: <u>Can I sketch a map of my settlement (local area)?</u> You will need: pencil and paper (You need to keep this map for next week's lesson!) 						
Session 5	 How can we add symbols and a key to our map? Watch and complete this lesson. Can I add symbols and a key to my map? 						
	You will need: pencil and paper						
Session 6	 Can we compare two schools? Watch the virtual tour of your own school (<u>Belleville Primary School</u>, <u>Belleville Wix Academy</u>, <u>The Alton</u>, <u>Churchfields</u>). Watch the virtual tour of another school (Belleville Wix Academy look at the Alton and vice versa; Belleville Primary School sites look at Churchfields and vice versa. Show the similarities and differences between your school and another by either recording a video, creating a poster OR a piece of writing.)					


Resource 1
The Allies




<u>Churchfields</u>

<u>Return to main page</u>









Similarities	Differences		

Resource 3

Local High Street Roehampton (The Alton)



Barber Shop

Pharmacy



Hair Salon

Charity Shop



Restaurants

Flats above shops



Restaurants

Flats above shops

Wellness Centres

Barbers



Dry Cleaners

Post Office



Food store

Telephone box

Housing



Post Office



Fish and Chip Shop

Costa



Beckenham high street with St Georges Church in the back ground.



Italian restaurant- Pier Luigi's



Beckenham Pharmacy and Red Cross Charity Shop



HSBC Back and Lidl



Dessert shop – Afters Pizza Express



Beckenham Cinema

Lavender Hill (Belleville Wix Academy and Belleville Meteor)

Return to main page



Coffee shop



Sainsburys

Apartments



Laundry service



Co-op supermarket

Apartments



Launderette

Restaurant

Medical and Dental Service



Bus Stop

Charity Shop

Tailors (making/altering clothes)



Nail and Spa service



Off License Store

Pharmacy

Northcote Road (Belleville Webbs)

Return to main page







Toy Shop



Community shop - Clothes Shop - Estate Agency



Art Gallery



Super Market



Church




Café - Restaurant - Home store - Restaurant

Return to main page

Shops	Food	Services (an activity that fulfils a human want or need)	Housing	Transport

Resource 5
Return to main page

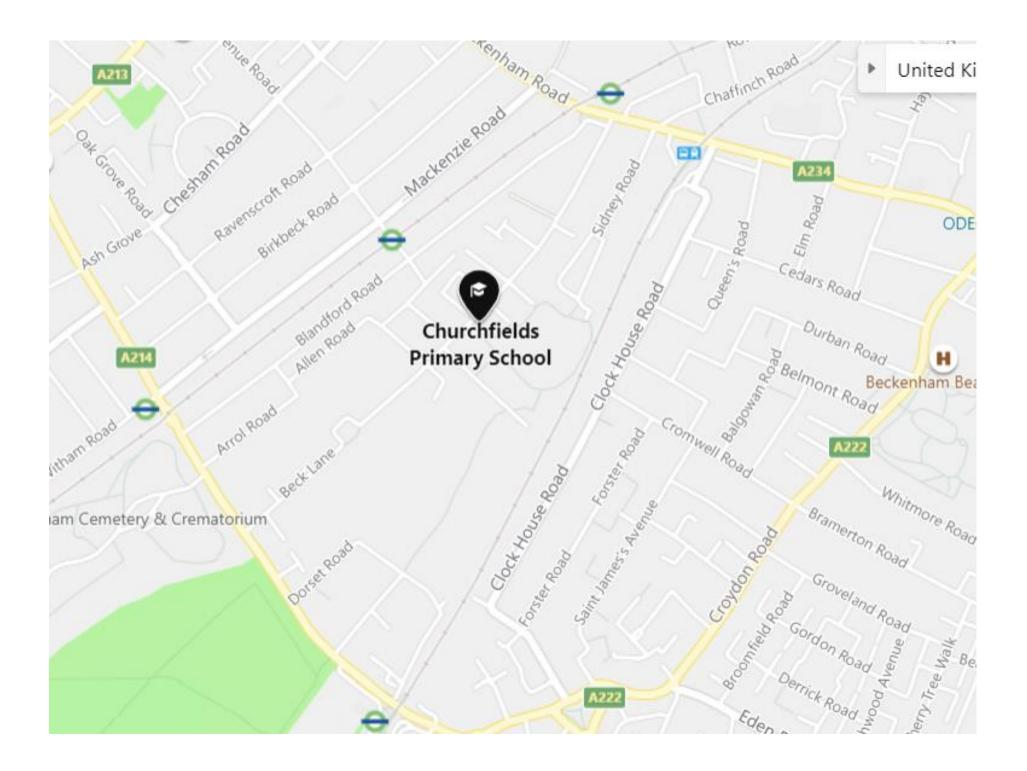





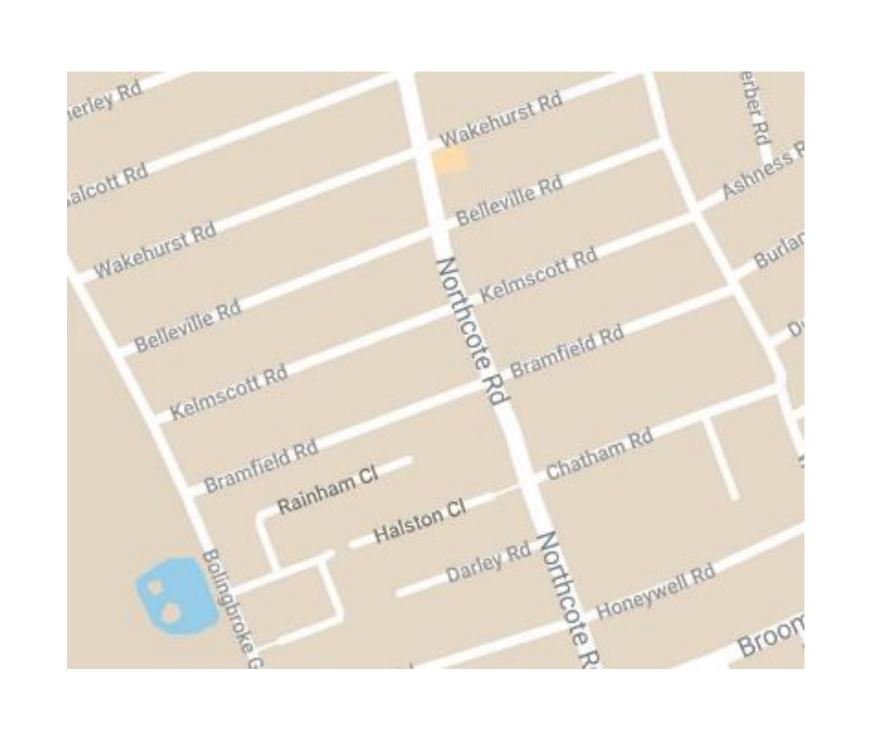
<u>Churchfields</u>

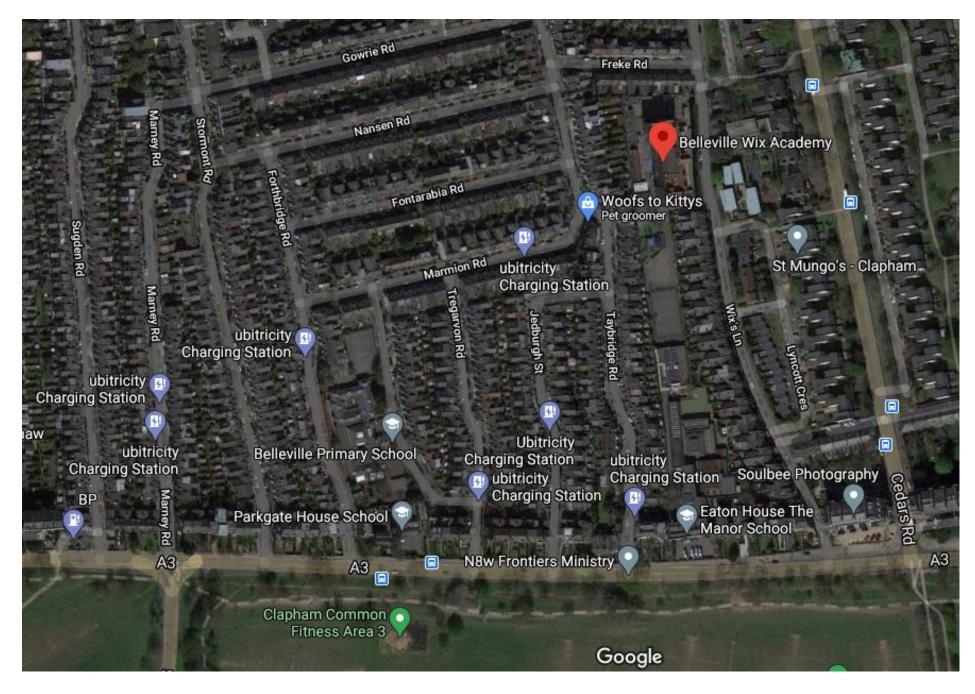
Return to main page

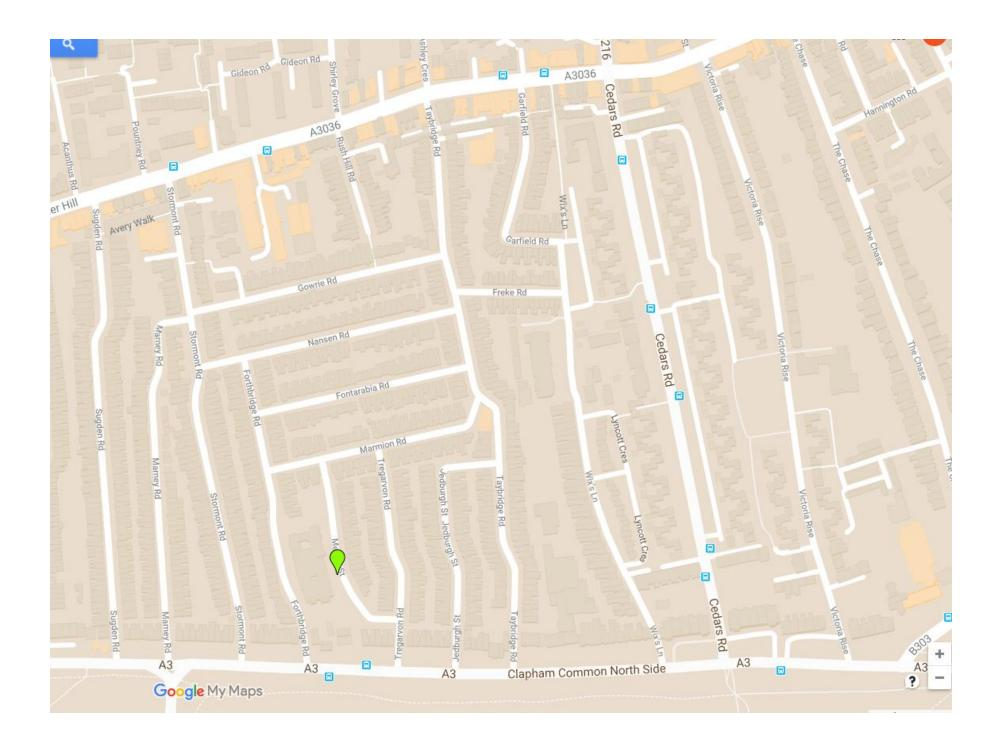












<u>The Alton</u> <u>Return to main page</u>



